

Walking Guide

7 complete self-guided walks

www.visitisleofman.com/walking






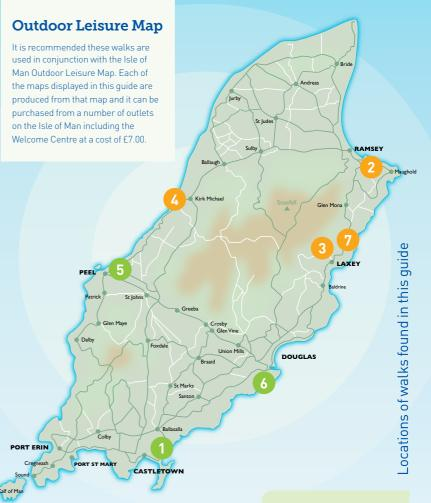
Go at your own pace

Within its modest shores, encircled by the wild Irish Sea, this Celtic gem is home to a wealth of walks in a beautiful and diverse landscape. There's something to suit all ages and abilities, from gentle rambles on the level to long distance footpaths with challenges for the seasoned walker.

The Manx countryside offers a visual feast in every season, so if you're an all-weather walker, any time of year is a good time to visit. The varied programme of the annual Isle of Man Walking Festival is guaranteed to get you off on the right foot, while planning your own walks couldn't be simpler - start by taking inspiration from this guide.

Plentiful travel links with the UK and Ireland make the Isle of Man convenient for a short break or more. Once you're here, you'll also find it easy to get around, whether or not you have your own transport: bus links serve the whole Island and connect to the majority of walking routes. In addition, our renowned heritage rail network allows you to combine a day's walking with unique vintage travel. Walking also offers an ideal way to explore the Island's fascinating heritage and abundance of wildlife.





WALK GRADINGS

- **LEISURELY** walks for reasonably fit people with at least a little country walking experience. The route will include un-surfaced rural paths and tracks. Walking boots and suitable clothing are recommended.
- MODERATE walks for people with country walking experience and a good level of fitness. The route will include some steep paths and open country. Walking boots and suitable clothing are essential.
- STRENUOUS walks for experienced country walkers and a very good level of fitness. The route will include some hills and rough country. Walking boots and suitable clothing are essential.

Please note these walk gradings are a general guide only. Bear in mind the distance of a walk, regional differences and the possibility of inclement weather may make a walk more difficult than anticipated.

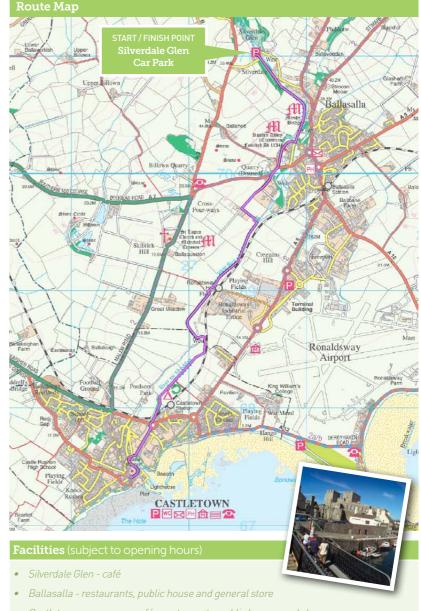
1 Silverdale Glen and Castletown

A glen and riverside walk taking you through some beautiful Manx countryside. Allow yourself sufficient time to explore the historical Rushen Abbey and Castletown, the ancient capital of Mann.

Grading:	Leisurely	
Distance:	2.6 miles (+ different return options)	
Start:	Silverdale Glen Car Park	
Map Ref:	275 712	
By Car:	Take the A5 road from Douglas to Castletown. Park by Ballasalla Village Hall.	
By Rail:	Alight at Ballasalla Station, Rushen Abbey is signposted from the station.	
By Bus:	Services 1,1A,2,10, 11,11A,12 and 12A connect Douglas to Ballasalla. Services 8 and 8A connect Ballasalla with Port Erin, Foxdale and Peel (limited service).	

Route

- After exploring the delights of Silverdale Glen head towards Castletown with the river on your left.
- 2. There are a number of footpaths to choose from, all of which lead to the Monks' Bridge at Ballasalla.
- 3. When you arrive at the Monks' Bridge, do not cross it but continue along the river to the ford and footbridge at Ballasalla.
- 4. When you arrive at the footbridge turn right, away from the river, and walk along a lane behind Rushen Abbey. (Should you wish to visit Rushen Abbey, continue to walk along the river; you will find the entrance on your right.)
- 5. After a few minutes you'll reach the main road. Cross the road and turn right. Take the footpath on your left immediately after the bend.
- 6. Turn left at the farm and right shortly afterwards at the old ruins.
- 7. You are now walking along the Silverburn River again. Continue along here to Castletown.
- 8. The footpath finishes at the road bridge. Cross the road and continue to follow the river as it enters Castletown harbour.
- 9. Continue to follow the river, crossing the road at the next road bridge. Castletown is immediately in front of you.
- 10. Return by walking back along the river or by catching a bus or steam-train to Ballasalla and then walking back to the car park at Silverdale Glen.



- Castletown numerous cafés, restaurants, public houses and shops
- Public Toilets are located at Ballasalla Station, Ballasalla Village Hall and Silverdale Glen

Points of Interest (subject to opening hours and admission charges)

- Silverdale Glen Children's Victorian Carousel
- Ballasalla Monks' Bridge, Rushen Abbey
- Castletown Castle Rushen, Old House of Keys, Nautical Museum, Old Grammar School

2 Maughold, Port Mooar and Port e Vullen

This outstanding coastal walk in the north of the Island provides spectacular views and the opportunity to spot plenty of wildlife, returning via a quiet country lane through rolling farmland.

1			
	Grading:	Moderate (very steep in places)	
	Distance:	4.5 miles 2 MODERATE	
	Start:	Port Lewaigue Car Park	
١	Map Ref:		
	By Car:		
	By Rail:		
	By Bus:		

Route

- 1. From Port Lewaigue head south, following the *Raad Ny Foillan* (coastal footpath) signs around the Gob ny Rona headland and onto the beach at Port e Vullen.
- 2. Please note that access to the foreshore is restricted at high tide. Walking on the road will take you to the same point at Port e Vullen.
- 3. Leave the shore via the slipway at Port e Vullen, turn left onto the quiet road.
- 4. After about 100 yards follow the Raad Ny Foillan (coastal footpath) sign on the left.
- You are now on Maughold Brooghs, heading towards Maughold Head lighthouse.
- 6. After 1.5 miles you will reach a track on the left which leads down to St Maughold's Well.
- The coastal footpath leads behind the St Maughold's Church. If you wish to view the Celtic and Manx crosses they are on display in the churchyard in the cross house to the right.
- Continue following the coastal footpath behind the church as it leads to the hidden cove of Port Mooar.
- 9. Follow the lane from Port Mooar to the quiet road and turn right back towards Maughold.
- 10. Continue on this road, through the hamlet of Maughold and back to Port Lewaigue.

TOP TIP

Take a short diversion to St Maughold's Church in the village to view the large collection of wonderful ancient crosses.



Facilities (subject to opening hours)

• Public Toilets are located outside the grounds of St Maughold's Church.

Points of Interest (subject to opening hours and admission charges)

- The Island's largest display of Celtic and Manx crosses are found at St Maughold's Church.
- St Maughold's Well (via a steep path)

Nature - Watch

Maughold Brooghs is an excellent area for observing marine and bird life. Many wild flowers grow here, including orchids. Grey Seals can easily be spotted in the waters off Maughold Head and around Port Mooar.



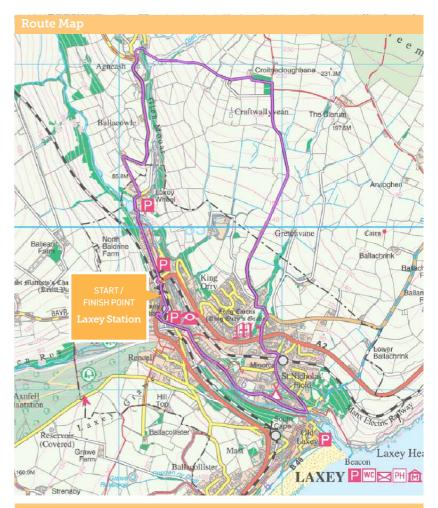
3 Laxey, Agneash and King Orry's Grave

Magnificent views of Snaefell and surrounding hills, the historic Great Laxey Wheel, the mythical King Orry's Grave and the charming village of Laxey all combined in one beautiful walk.

Grading:	Moderate (very steep in places)
Distance:	4 miles 2 MODERATE •
Start:	Laxey Station
Map Ref:	
By Car:	
By Rail:	
By Bus:	
	Distance: Start: Map Ref: By Car: By Rail:

Route

- 1. Cross the main road opposite the station and proceed up Ham and Egg Terrace, following the signs to the Laxey Wheel. The wheel can be seen directly infront of you.
- 2. Walk past the entrance to the wheel, continuing up the steep but very quiet road for just under a mile to the hamlet of Agneash.
- **3.** Go straight ahead, past some small cottages on the right, taking the footpath running alongside a garden and across a footbridge.
- **4.** Follow this footpath as it heads towards the ruins of a large house. Continue behind the house and diagonally across a field, pass some old mine workings.
- Continue to follow the footpath and when it runs alongside a house, climb the few steps up the bank heading towards a cottage and a plantation.
- 6. Take the stile over the dry stone wall and turn right going through the wood. Turn right again when you reach the footpath junction.
- 7. The footpath then crosses the river as you head down towards Minorca. When you reach a small housing estate turn right onto the road. King Orry's Grave is just a short distance along on both your left and right hand side.
- 8. Cross the main road and continue down the hill to the harbour and beach.
- 9. To return to the station, retrace your steps and take Glen Road, heading towards the Woollen Mills where you can find a gallery and tearoom. After the Mills, take the lane to the right of the bridge up to the former washing floors, the Snaefell Wheel and the Great Laxey Mines Railway. Laxey Station can be found on the main road a short distance to the left.



Facilities (subject to opening hours

- Laxey numerous public houses, restaurants and cafés
- Public toilets are located at Laxey Station and Laxey Promenade

Points of Interest (subject to opening hours and admission charges)

Great Laxey Wheel, Snaefell Wheel and the Washing Floors, Great Laxey Mines Railway,
Laxey Woollen Mill. Snaefell Mountain Railway



Minke Whales may be spotted off the Island's east coast in the waters around Laxey Bay during the Autumn and Winter months. You may also catch a Bottlenose Dolphin between the months of October and March.

Nature - Watch

4 Glen Mooar and Glen Wyllin

Two beautiful glens, a disused Victorian railway line, an ancient site, a nature reserve and one of the Island's tallest waterfalls. What more could you want from a short walk?

Grading:	Moderate (steep and rocky in places)		
Distance:	4 miles 2 MODERATE •		
Start:	Glen Wyllin Campsite Car Park		
Map Ref:	312 905		
By Car:	From Douglas, follow the A1 west to Ballacraine. Turn right at the traffic lights and take the A3 to Kirk Michael. On entering the village, turn left along the A4 in the direction of Peel. At the foot of the hill turn right and find parking close to the beach.		
By Bus:	Services 5,5A, 5C,6A and 6C from Douglas to Ramsey, stopping in Kirk Michael.		

Route

- Walk past the camp site buildings and take the footpath on the right. A short climb up the wooden steps takes you to the dismantled railway track.
- 2. Continue along here for just under a mile, passing beneath two bridges.
- When you reach a lane, go straight ahead passing through a gate. This footpath meanders down into Glen Mooar.
- 4. Cross the footbridge and turn left. You are now walking up the glen towards the waterfall.
- 5. At the top of the glen, turn left to visit Spooyt Vane, one of the Island's tallest waterfalls.
- 6. Return to the footpath and at the top of the glen go through the gate and over the footbridge.
- Turn left, pass the parking area and take the narrow road to the right. Continue along here and up the hill for 0.5 miles.
- Turn left onto the by-way sign-posted Cooil Dharry. Continue along here for one mile.Should you wish to visit the nature reserve you will pass the entrance after 0.8 miles.
- Shortly after the nature reserve you'll walk past a few houses to reach the A4. The lane taking you back to Glen Wyllin and your start/finish point is immediately in front of you.



Finish your walk with a short diversion into Kirk Michael village where the cross slabs from Cabbal Pherick are on display at the Parish Church.



Facilities (subject to opening hours)

- Kirk Michael Post Office, Mitre Public House, Quayles Store, Glen Wyllin Campsite Store
- Public toilets are located at Glen Wyllin Campsite and Kirk Michael (main road)

Points of Interest (subject to opening hours and admission charges)

- Cabbal Pherick (St Patrick's Chapel), an early Christian keeill
- Spoovt Vane waterfall

Nature - Watch

Cooildarry Nature Reserve, owned by the Manx Wildlife Trust makes for a lovely wooded riverside walk. In springtime, the woodland floor is carpeted with primrose, wood anemone, wood sorrel, lesser celandine and bluebell.



5 St John's and Peel

A predominately flat walk using old railway lines which takes you through rolling Manx countryside. A short coastal section takes you to the city of Peel before returning along the Heritage Trail.

Gradii	ng:	Leisurely		
Distar	nce:	7 miles	LEISURELY •	
Start:		Car park opposite St John's school		
Map R	ef:			
By Ca	r:			
By Bu	S:	Services 4, 5,5A, 5C,6,6A and 6C from Douglas to St John's.		

Route

- 1. Take the Heritage Trail heading towards Peel. A little under 0.5 miles a bridge takes you across the River Neb.
- 2. Just after the bridge, take the steps and footpath on the right (next to a sub-station).
- After a hundred yards you will reach the A1. The footpath continues on the other side of the road. Take care crossing as this is a fast section of the road. You now continue along the old railway track for 1.8 miles.
- 4. Leave the track at Ballagyr Lane and turn left.
- 5. After a hundred yards, take the lane on the right which leads to the A4.
- Turn left and almost immediately take the footpath on the right, signed the Raad Ny Foillan. Continue along this coastal footpath for 1.5 miles into Peel.
- Walking alongside the harbour, past the Leece Museum heading towards the House of Manannan, but do not cross the footbridge. You are now leaving the Raad Ny Foillan (coastal footpath).
- 8. Continue past Peel Transport Museum and Moore's Traditional Kipper Factory to find the Heritage Trail directly in front of you.
- 9. Keeping the River Neb on your right, continue along the trail for 3 miles back to St John's.



Allow some time to explore the narrow streets and museums of Peel. Sample some traditional Manx Ice Cream, or take a stroll around the outside of Peel Castle to view the Grey Seals.



Facilities (subject to opening hours)

- St John's café and public house
- Peel numerous catés, restaurants and public houses
- Public toilets are available on the main road in St Johns and the seafront in Pee

Points of Interest (subject to opening hours and admission charges

- St John's Tynwald Hill (the ancient site of the Manx parliament), Tynwald National Park
- Peel House of Manannan, Leece Museum, Transport Museum, Moore's Kipper House
- Heritage Steam Trail



Basking Sharks, Minke Whales and Grey Seals can all be spotted around the Breakwater in Peel.



6 The 'real' Fairy Bridge and Marine Drive

This walk gives you a glimpse into how the Victorians spent their holidays on the Isle of Man plus the (very important) opportunity to greet the Little People.

Grading:	Leisurely	
Distance:	6 miles LEISURELY	
Start:	Douglas Steam Railway Station	
Map Ref:	379 751	
By Car:	All major routes to Douglas. Day parking at Chester Street or Shaws Brow.	
By Rail:	The Isle of Man Steam Railway Douglas terminus is located at the top of North Quay.	
By Bus:	All major bus routes serve Douglas the capital of the Isle of Man.	

Route

- From the steam railway station take the road across the harbour and turn right. Continue along the main road for approximately 200 yards.
- 2. When you reach the gates of The Nunnery, take the footpath which runs between Middle River and the railway track through the grounds of The Nunnery.
- 3. Continue along the edge of the golf course until you reach the main road again.
- 4. Turn right. Cross the road just after the school and take the footpath on the left next to a farm.
- **5.** After just under 0.5 miles you will reach a ford and footbridge. Before you cross the river take the hidden footpath on the right. This will take you to the real Fairy Bridge.
- 6. Returning back to the track, cross the river and continue for about 400 yards and then turn left along the tarmac track leading to the A25.
- 7. Turn left, go over the railway bridge and then turn right.
- 8. Continue along this quiet road for about 400 yards.
- 9. Turn left at Keristal. You are now walking along Marine Drive.
- **10.** Continue along this very quiet road, which is partially closed to traffic, for approximately 3 miles as it hugs the coastline to Douglas.
- 11. Shortly after passing through the stone gateway, the Great Camera Obscura is on the right.

 Also on Douglas Head is a statue of Sir William Hillary, the founder of the RNLI.
- 12. Meander down Douglas Head to Douglas Harbour and back to the steam railway station.



 Public toilets are located at Douglas Market Hall (corner of North Quay/Market Hill) and at the steam railway station

Points of Interest (subject to opening hours and admission charges)



7 Dhoon Glen

Dhoon Glen is one of the Island's most dramatic glens and waterfalls, nestling in a steep-sided valley, which leads to an isolated cove. The return route takes you over the cliffs with stunning coastal views before walking amongst the tree canopy and back to the car park.

Grading:	Moderate (a short but strenuous walk)	
Distance:	2 miles 2 MODERATE •	
Start:	Dhoon Glen Halt on the Manx Electric Railway	
Map Ref:	452 864	
By Car:	Take the A2 Douglas to Ramsey Coast Road to the Dhoon. There is plenty of parking to be found directly opposite the Dhoon Glen Halt and the glen's entrance.	
By Rail:		
By Bus:		

Route

- 1. Take care to cross the Manx Electric Railway tracks and enter the glen adjacent to the café.
- 2. Turn left and take the path infront of the toilets that takes you down into the glen.
- 3. Continue along the riverside walk through the glen until you reach Dhoon Bay.
- 4. Turn right, cross the stream (usually accessible without any problems).
- 5. Take the footpath at the cliff edge.
- Follow this track as it winds its way up to the headland.
- 7. The path then turns inland. You are now walking above the glen.
- 8. Just before you reach a lane, take the track on the right.
- Following this track leads you back to the picnic area at the top of the glen.



Combine this walk with a journey on the Manx Electric Railway, visiting the attractions in Laxey or the range of independant shops in Ramsey. Alternatively, explore another of the Island's Victorian Glens: Ballaglass Glen and Cornaa Beach are both just a short tram journey to the North.



Long Distance Walks

Raad Ny Foillan

The Raad Ny Foillan (Way of the Gull in Manx Gaelic) is approximately a 95 mile (153 kilometre) footpath hugging the Island's coast. The route runs through beaches, roads, fields and clifftops, affording lots of wildlife spotting opportunities and insights into the Island's heritage along the way. You can either choose to walk the whole footpath in one go over a period of 5 or 7 days or complete small sections of the footpath at a time, it's entirely up to you.

Bayr ny Skeddan

The Bayr Ny Skeddan ('The Herring Road') runs 14 miles (22 kilometres) from Castletown to Peel. It is so called because it was once the route taken by Manx fishermen between the two key ports. For the first three miles, the route follows the Millennium Way, before diverging after Silverdale Glen and ascending in the direction of South Barrule. At Glen Maye, it joins the Raad Ny Foillan (coastal footpath) into Peel.

Millennium Way

The Millennium Way was established in 1979 to celebrate the Millennium year of Tynwald. A distance of 28 miles (45 kilometres) it runs through the heart of the Island from Sky Hill near Ramsey to Castletown, covering both roads and open moorland.

Heritage Trail

The Heritage Trail is a 10.5 mile (17 kilometre) walk from Douglas to Peel along the former Isle of Man Railway company line. This gentle walk winds through scenic countryside and is also popular with off-road cyclists.

International Appalachian Trail

The International Appalachian Trail originated in the United States as an international extension of the renowned US Appalachian Trail that extends from Georgia to Maine. The goal is to establish a long distance walking trail that extends to all geographic regions once connected by the Appalachian Mountains, of which the long distance footpath the Raad Ny Foillan is a part.

Green Lanes

There are many miles of ancient 'unmade roads' in the Isle of Man. They are rights of way through the countryside, not just for walkers but also for other users including mountain bikes, horses and motorcycles. These roads are known as 'green lanes' but some are classified as 'Greenway Roads' on which vehicles are restricted. The latest editions of the 1:25,000 Public Rights of Way and Outdoor Leisure Map or OS Landranger 1:50,000 series will provide you with all of the information you need to plan your perfect day out.

Go to www.visitisleofman.com/walking for more information



Wildlife Watching

Ayres Visitor Centre and Nature Trail

The Ayres National Nature Reserve, covering several miles of lichen heath, shingle beach and sandy dunes, is famous for its wildlife, rare flora and nesting birds. The Ayres coastline is also a great place to spot marine wildlife. The Visitor Centre is open May - September (free admission).

Scarlett Visitor Centre and Nature Trail

Just south of Castletown, Scarlett's rugged limestone and volcanic rock formations are a great place for rockpooling, fossil-hunting and birdwatching. The Visitor Centre, which tells you more about the area's geology and wildlife, is open May - September (free admission).

Nature Reserves

The Manx Wildlife Trust manages 22 local nature reserves, encompassing almost 300 acres of land. Eight of the reserves are open to the public, which are places of tranquility, where you can relax and enjoy the sights and sounds of nature. Go to www.manxwt.org.uk for more information.

Marine Wildlife

While a boat trip naturally offers the best chance of marine wildlife encounters, there are plenty of good vantage points around the coast for sightings and permanent binocular sites let you take a closer look:

Basking Sharks

Where: All around the coastline but most commonly sighted along the west coast around

Peet breakwater and Marbyt Bay

When: May - September

Bottlenose Dolphins

Where: East coast, especially Marine Drive and Douglas Bay.

When: October - March

Risso's Dolphins

Where: South-east coast from Douglas to The Sound.

When· Anril - Augus

Minke Whales

Where: West coast (Summer), especially Niarbyl Bay; east coast (Autumn/Winter)

especially Marine Drive, Laxey Bay, Bulgham Bay

When: June - Decembe

Grey Seals

Where: The Sound; Peel; The Ayres; Maughold Head; Langness

When All year round

Top ways to go walking in the Isle of Man

· Wardens Walk

These self-guided walks are planned by the Forestry's experienced and knowledgeable warden around the Island's plantations. They take in some of the Island's best landscapes and vary in difficulty, distance and terrain. The walks can be downloaded at www.visitisleofman.com/walking or purchased at the Welcome Centre, Sea Terminal.



Join the Festival

The Isle of Man Walking Festival is crammed with walks for all abilities and interests. All walks are guided by knowledgeable walk leaders who will accompany you through the Manx landscape, taking in the Island's wildlife and its dramatic past - www.visitisleofman.com/walkingfestival

Manx Wildlife Trust organise a series of guided walks during the year where you can explore parts of the Island you might not have considered before, whilst spotting wildlife along the way. Go to www.manxwt.org.uk for more information.

Curator Walks

A series of guided walks ran by Manx National Heritage exploring ancient monuments, coast and countryside in May to August. Go to www.manxnationalheritage.im/whats-on to find out more.



····· Ghostly goings on

The historic, winding streets of Douglas, Peel, Castletown and Ramsey are alive with strange and chilling echoes from the past. Ghost walks bring to life ghoulish characters and incidents from Manx history and myth. Go to www.visitisleofman.com for more information.

There are many qualified tour guides offering walks for all abilities that vary in length and location. Go-Mann Adventures offer a number of guided walks led by Dr Andrew Foxon, Manx Registered Tour Guide and qualified Walking Group Leader. Find out more at www.facebook.com/GoMannAdventures

Manx Activity Trails offer self-guided maps for driving, walking and kids days out, with a few fun questions along the way! Go to www.matsmaps.com for more information.



This family friendly activity is a great way of seeing the outdoors. Why not try finding one of the 25 caches hidden along the Millennium Way or the one hidden at the Tower of Refuge in Douglas Bay, only accessible when tide times permit! Go to www.geocaching.com for more information.

Glorious Glens

The Island's 18 National Glens are jewels in the Island's wild landscape. Whatever the weather the glens offer a wonderful way to get away from it all and are a paradise for walkers, artists and nature lovers.

Endurance Events

The 85 mile Parish Walk is the Isle of Man's ultimate road-walking endurance event whilst the End 2 End Walk takes participants from the Island's most northerly point to it's most southerly. Go to www.visitisleofman.com/whatson for more information.

Getting Around

Bus & Rail

Bus Vannin offers a comprehensive public transport service around the Isle of Man. Individual journey tickets are available from the bus driver. The Heritage Railway Transport System, comprising the Manx Electric Railway, Steam Railway and the Snaefell Mountain Railway, runs on a regular basis between the months of March and October. Many of the walks featured in this guide tie in with the railways.

Multi-journey smart cards are a great way to make the most of the Island's transport network. Go Explore Cards include all rail and bus services along with the Douglas Horse Trams. Go Explore Heritage Cards include all this plus free access to Manx National Heritage sites.

Get your tickets and timetables from the main bus and railway stations, and the Welcome Centre. For more information visit www.iombusandrail.info.

Travelling with Dogs

The Isle of Man is full of great walks and locations that you and your dog can enjoy together while visiting the Island. We ask that while you are on the Isle of Man you are respectful of the countryside, keep your pet under control and on a leash through towns and villages. For more information about travelling to the Island with your dog refer to www.visitisleofman.com/dogs

Eating Out

You're never far away from somewhere good to eat in the Isle of Man; most of our recommended walks tie in with cafés, pubs and restaurants. Pick up your free copy of the Taste Isle of Mandirectory for a complete list of quality-assured eating out establishments. Available at the Welcome Centre or go to www.visitisleofman.com/taste.



Staying Safe

Coastal Safety Guidelines

- Keep to the path, away from cliff edges and overhangs
- Always supervise children, especially near cliff edges
- · Wear or carry warm and waterproof clothing
- Cliff top walking can be dangerous in high winds
- Beware of taking shortcuts across beaches you may be cut off by the tide
- The coastal path is for walkers, it is not suitable or safe for cycling or horse riding

We ask that you do...

- · Keep to paths across farmland
- Close all gates unless it is obvious that they are intended to stay open
- Keep dogs under control
- Clear up your litter, particularly glass

We ask that you don't...

- Disturb livestock
- Drop lighted cigarette ends
- Pick wild flowers
- Disturb birds' nests
- Damage walls or fences
- Trespass on private property
- Foul pools or streams
- Damage crops





Key Contacts

Isle of Man Forestry Directorate – 01624 801263
Isle of Man Weather – 0900 6243 300
Isle of Man Welcome Centre – 01624 686766
(open Monday to Saturday year round)
Nobles Hospital, Douglas – 01624 650000
Ramsey Cottage Hospital – 01624 811811

Travel and Accommodation: www.visitisleofman.com Bus and Rail: www.iombusandrail.info

Eating Out: www.visitisleofman.com/taste



Please note: While every effort has been made to include accurate and up-to-date information, the Department of Economic Development does not accept responsibility for any errors or omissions. For up to date information on bus and rail times go to www.iombusandrail.info.